



JAXA Agency Report Shinichi Sekioka(JAXA)





Contents

- GPM satellite Launch!
- ALOS-2 coming soon.
- About AMSR2 data use.
- Change the data policy of JAXA.





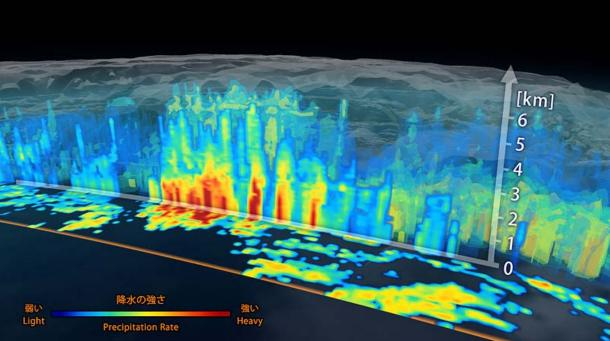
GPM Launch!


- Feb 28: "GPM" was launched.
- Mar 09: DPR observation started.
- Mar 25: The first images were released.
- After 6months, DPR products will be released.
 (plan)







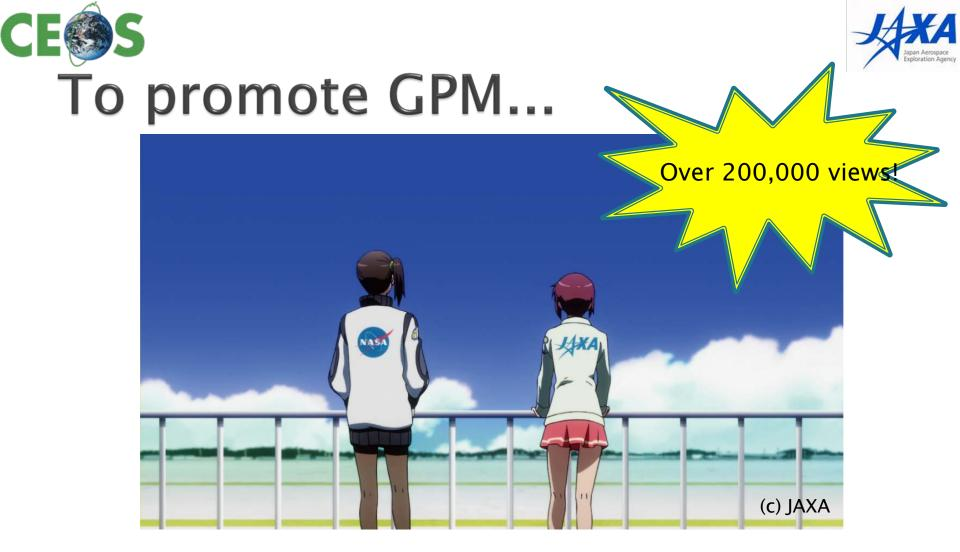




Apr 14–18, 2013

http://www.youtube.com/watch?feature=player_ embedded&v=C8mSEH4anEg

http://www.nasa.gov/press/2014/march/firstimages-available-from-nasa-jaxa-global-rainand-snowfall-satellite/#.UzIqVI5hTKg



http://www.youtube.com/watch?v=VGUddLHDVts http://www.satnavi.jaxa.jp/gpmdpr_special/movie/movie1.html





ALOS-2 coming soon.

ALOS-2 will be launched on May 24.





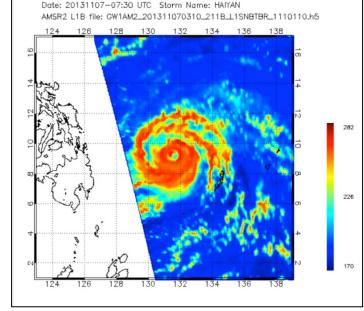






About AMSR2 data use.

NOAA utilizes SHIZUKU data for typhoon monitoring on Feb 3rd, 2014.



More detail... http://www.nesdis.noaa.gov/news_archives /jaxa.html

from NOAA HP





Policy Change

- JAXA changed the data distribution policy for earth observation satellites in August, 2013
- JAXA contributes to
 GEOSS Common Infrastructure
 GEOSS Data-Core





Data distribution policy for Earth Observation Satellites

Defined two categories as follows;
 A. Data with Low or Middle resolution
 B. Data with High resolution





10

A. Data with Low or Middle resolution

- In principle, the data with Low or Middle resolution such as earth environment monitoring satellite data is distributed with "full and open access" policy.
- ii) JAXA accepts non-discriminatory use and re- distribution of those satellite data by users.





Implementation Guideline for GCOM-W1 Data Provision

- Updated in September 2013 !
- Re-distribution to a third party is now not prohibited.
- Commercial use of AMSR-2 data became allowed without any authorization with JAXA, and no royalties are required.

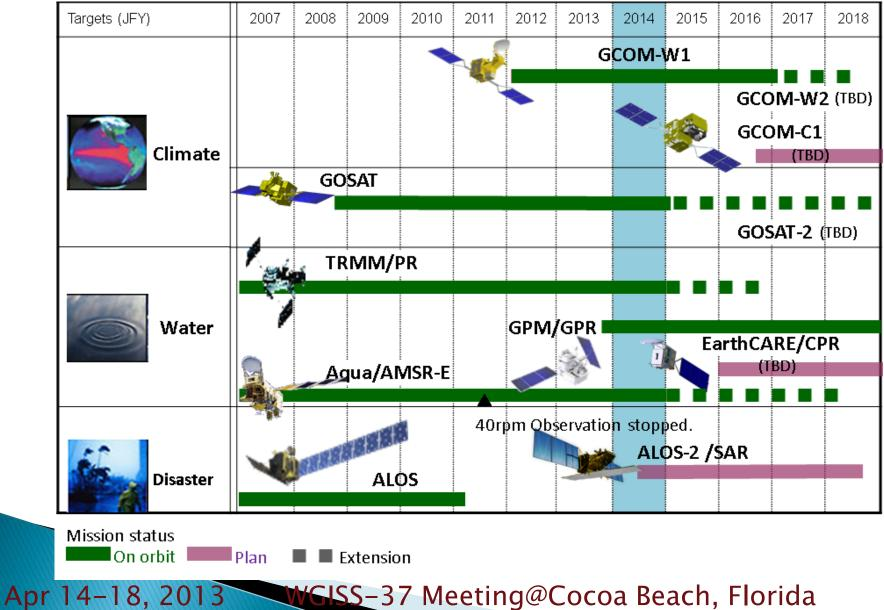




B. Data with <u>High resolution</u>

- Limited amount of data is provided to the user for the purpose of Disaster Management, Scientific Research, free of charge
- Distribution with the marginal cost to government users under the cooperative agreement
- iii) Private business operator distribute data with commercial price

Long-Term Plan of JAXA Earth Observation



13

Thank you for your attention !