

Quality assessment and land cover services in a collaborative clouds environment

Jérôme Gasperi

WGISS #37 Cocoa Beach, Florida - USA - April 16th, 2014 Note: this work is the result of the CNES/Astrium joint initiative within the « Open Mobility » thread - Cloud Computing of the OGC OWS-10 Testbed

Features

Orthorectification of raw image

Assess quality of the orthorectified image in terms of geometrical accuracy

Compute Land Cover map from an orthorectified image

Key points

Client base processing chain workflow between multiple clouds

Collaborative processing without raw data acquisition transfert between clouds

WPS based on demand processing

Integration of Orfeo Toolbox library within Constellation SDI

Airbus Defense and Space

WPS

Orfeo Toolbox

http://orfeo-toolbox.org/otb/

WPS

Constellation SDI http://www.constellation-sdi.org

WPS

WMS

CSW

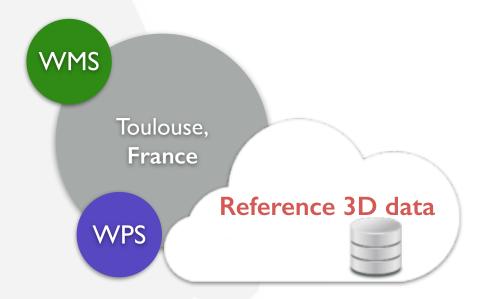
mapshup


http://mapshup.info

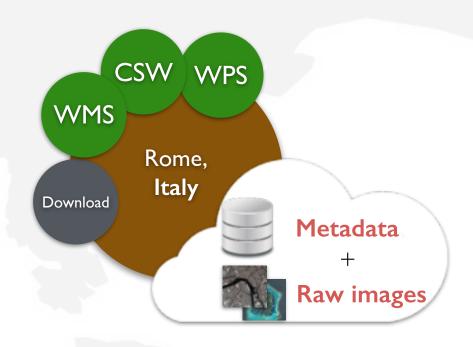
Web Client

Architecture











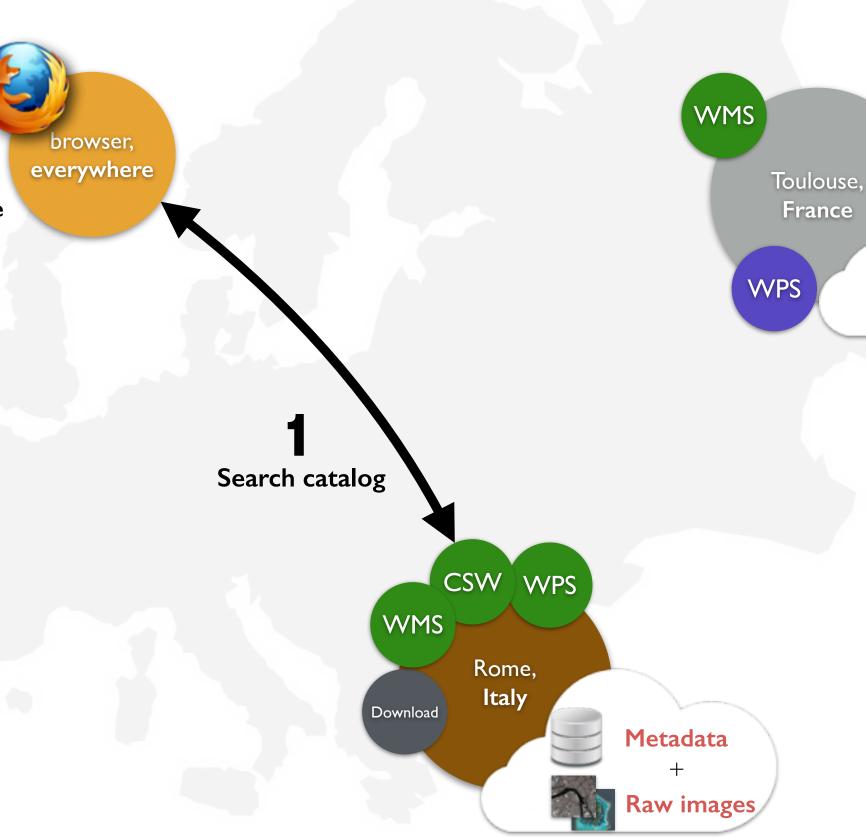









Orthorectify raw image stored on a Terradue infrastructure using a reference database and processing chain located at Airbus Defense&Space infrastructure without moving the data







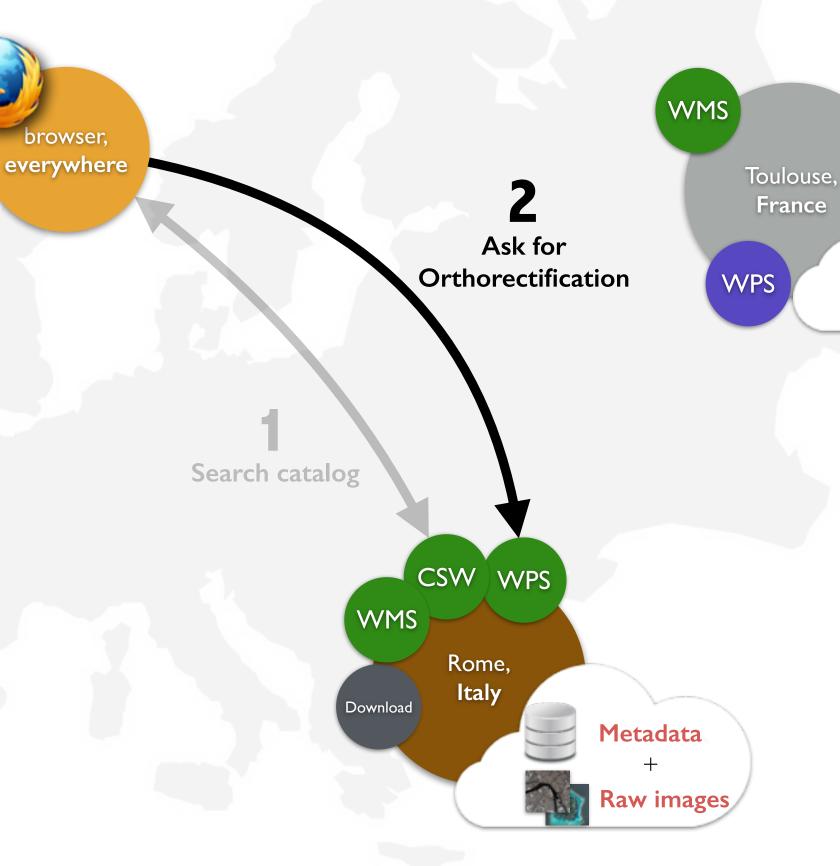









Orthorectify raw image stored on a Terradue infrastructure using a reference database and processing chain located at Airbus Defense&Space infrastructure without moving the data









browser,

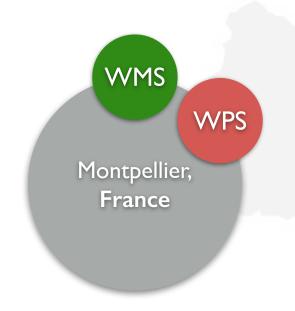


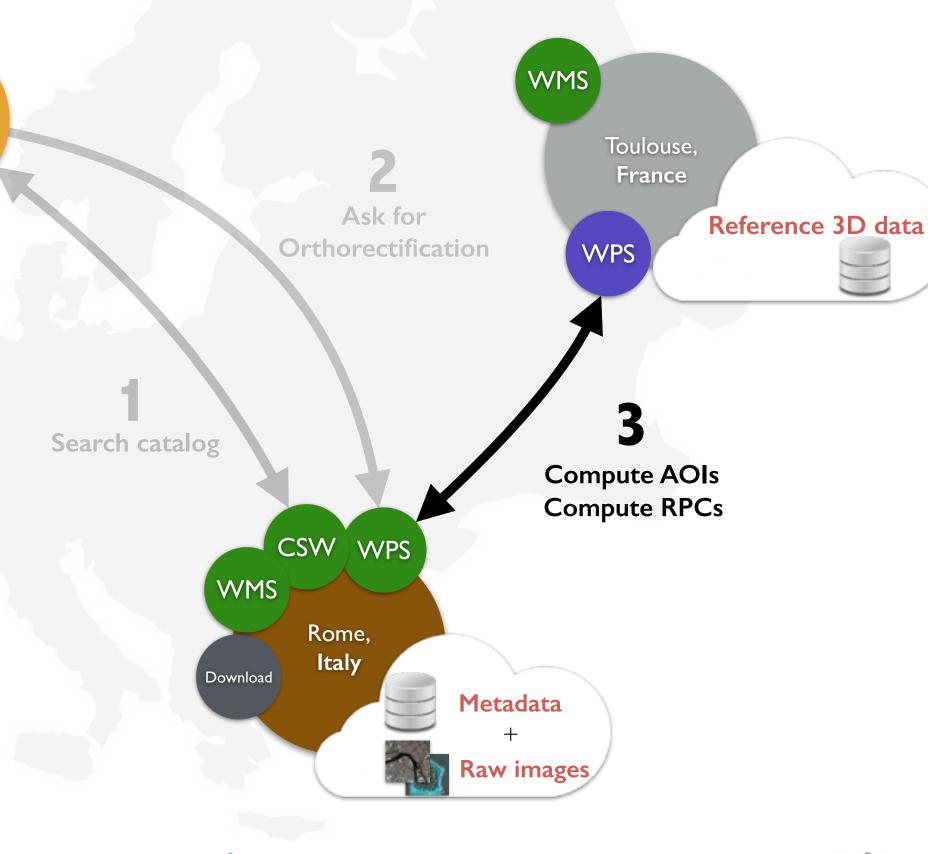




Orthorectify raw image stored on a Terradue infrastructure using a reference database and processing chain located at Airbus Defense&Space infrastructure without moving the data

browser, everywhere









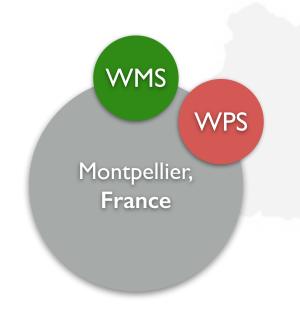


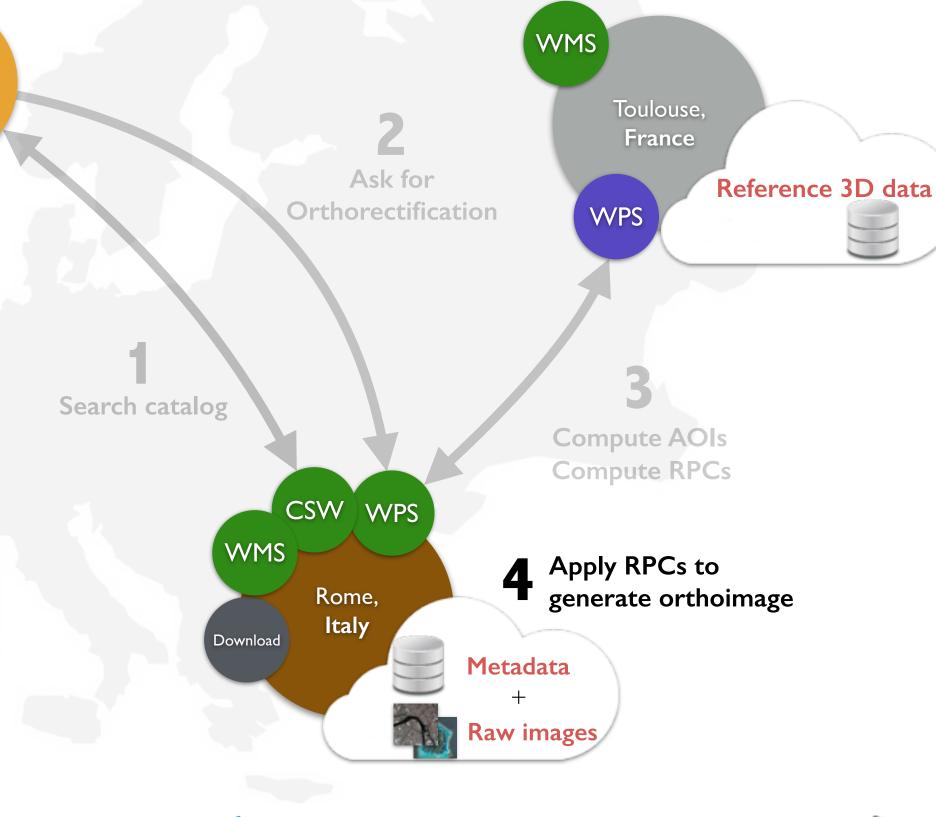




Orthorectify raw image stored on a Terradue infrastructure using a reference database and processing chain located at Airbus Defense&Space infrastructure without moving the data

browser, everywhere















Orthorectify raw image stored on a **Terradue** infrastructure using a reference database and processing chain located at Airbus Defense&Space infrastructure without moving the data

WMS browser, everywhere Toulouse, France Ask for Reference 3D data Orthorectification WPS Stream orthoimage **WMS** layer Search catalog **Compute AOIs Compute RPCs** CSW WPS WMS WMS Apply RPCs to WPS Rome, generate orthoimage Montpellier, Italy Download France Metadata Raw images










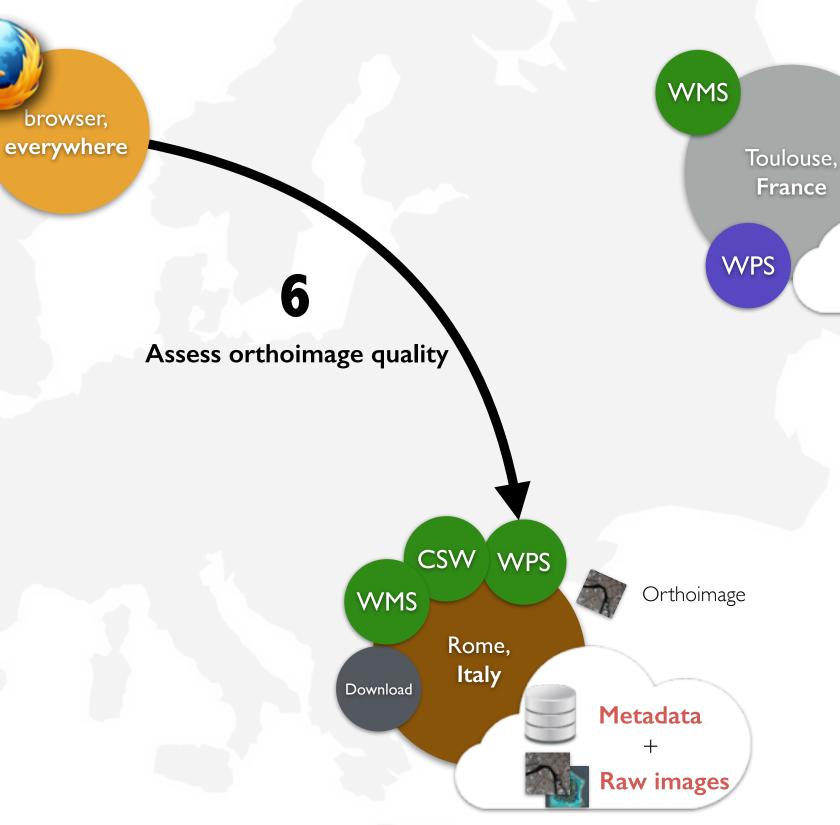


Assess Quality

Assess quality of the orthorectified image stored on **Terradue** infrastructure using a reference database and processing chain located at **Airbus**

Defense&Space infrastructure without moving the data














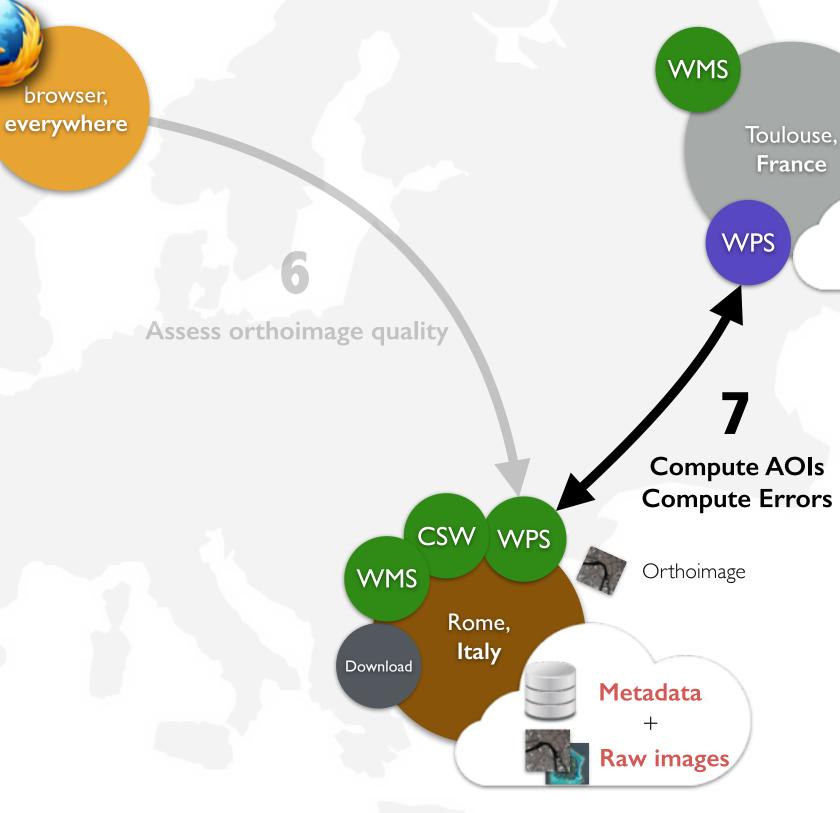


Assess Quality

Assess quality of the orthorectified image stored on **Terradue** infrastructure using a reference database and processing chain located at **Airbus**

Defense&Space infrastructure without moving the data














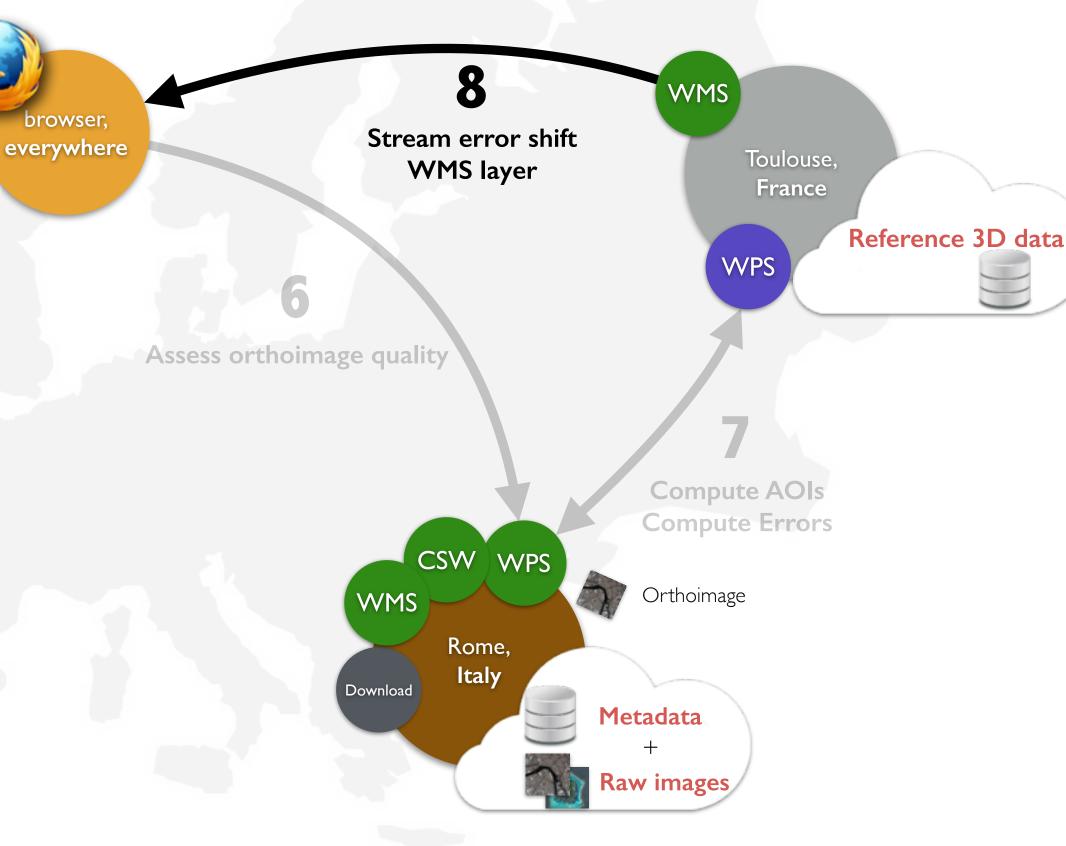


Assess Quality

Assess quality of the orthorectified image stored on **Terradue** infrastructure using a reference database and processing chain located at **Airbus**

Defense&Space infrastructure without moving the data















Land Cover WMS browser, Compute Land Cover from orthorectified image everywhere stored on **Terradue** infrastructure using **CNES** OTB Toulouse, processing executed on **Geomatys** infrastructure France Reference 3D data WPS Learning features **Compute Land Cover** from orthoimage (stored on cloud) CSW WPS WMS WMS WPS Rome, Orthoimage Montpellier, Italy Download France Metadata Raw images

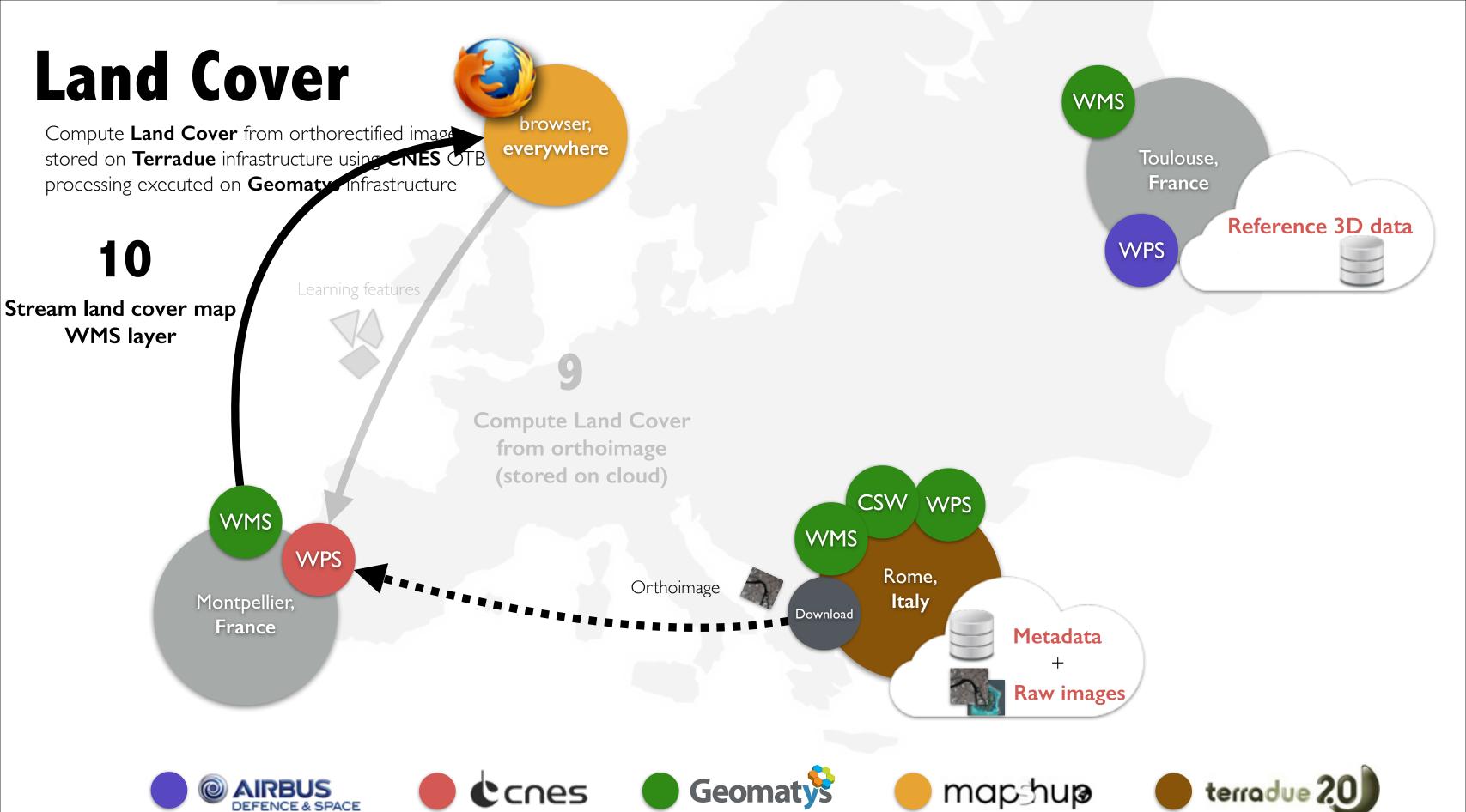














https://vimeo.com/90131217