

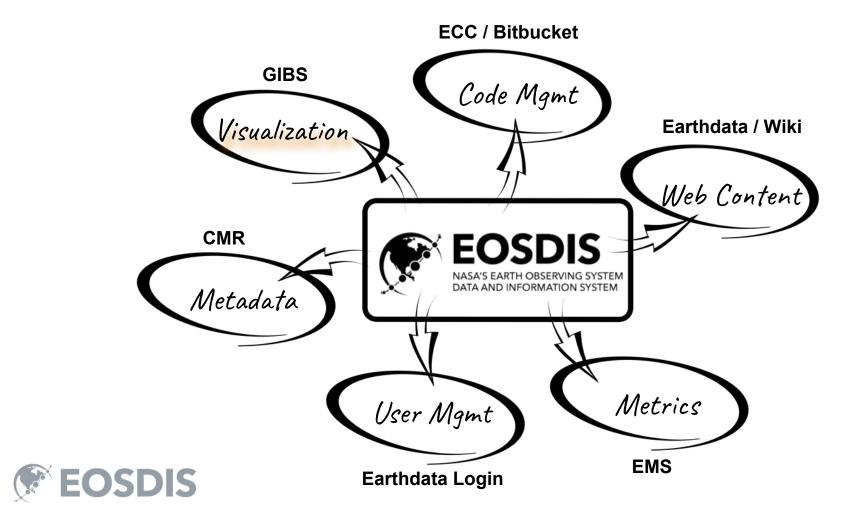
# Global Imagery Browse Services LANCE Status

Fall 2018 LANCE UWG Meeting

Matt Cechini GIBS Systems Engineer SSAI Inc.

## What is GIBS?



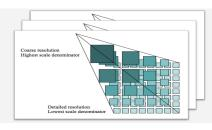


#### Visualization Flow







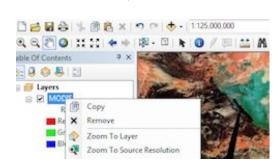








**Imagery** 



Web / Mobile Clients



**GDAL** Scripts

**GIS Clients** 

# Request Define Develop **Test** Review

Disposition internal or external request:

ESDIS / GIBS / SIPS / LANCE / DAAC / Science Team / UWG

Define ICD and Colormaps/Legends
GIBS / SIPS / DAAC? / Science Team?

Develop Image Generation Code SIPS / LANCE

Internal Imagery Testing
GIBS / SIPS / LANCE

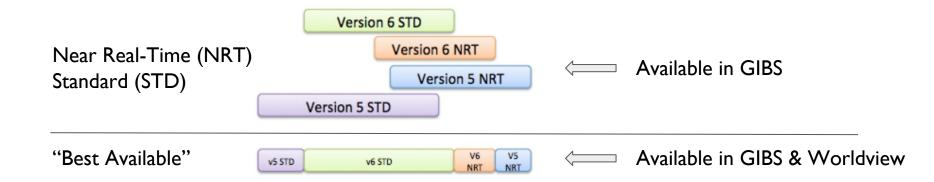
Review for image quality and correctness DAAC / Science Team



## **NRT Visualization Layers**



#### Visualization Layer Categories





#### **Existing NRT Layers**

- AIRS 28
- AMSR2 19
- GMI/IMERG 8
- ISS/LIS 2
- MISR 18
- MLS 14
- MODIS 98
- MOPITT I
- OMI/OMPS 17
- VIIRS 9



### Known Future NRT Layers Updates/Additions

- AIRS
  - Updated visualization algorithm
- AMSR
  - $\circ$  AMSR2  $\rightarrow$  AMSRU2
- GMI/IMERG
  - Rain/Snow → Precipitation update
- MODIS
  - MAIAC & Flood Product
- OMI/OMPS
  - Oloud Pressure?
- VIIRS
  - Atmosphere (SSEC)
  - Land/Snow/Ice (MODAPS/LDOPE)



#### Maintenance Ingest Continuity

#### Overview

- Previously halted all ingest during GIBS maintenance (4-8 hours)
- Continued ingest for selected NRT/STD products during GIBS maintenance
- Products initially selected based on metrics evaluation

#### Products

- AMSR2 Snow Water Equivalent and Rain
- O AIRS SO2
- o GMI/IMERG Rain, Snow, and Brightness Temp
- MODIS Aqua & Terra Corrected Reflectance, No-Data, AOD, and Land Surface Temp
- VIIRS Corrected Reflectance and Day/Night Band



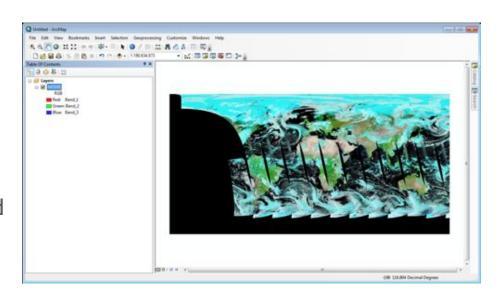
## **Upcoming Capabilities**



#### Public WMS Access

- Supports broader GIS usage
- Built on top of tile-based API
- All imagery and projections supported
  - Current issue with vectors in EPSG:3857
- GIS client issues with "time" remain
  - Fewer than with WMTS
- Requests serviced by Active-Active HA server pair for availability and performance
- Working with Disasters Portal and SEDAC Hazards and Population Mapper
- Stay tuned for public announcement





#### Matured Vector Support

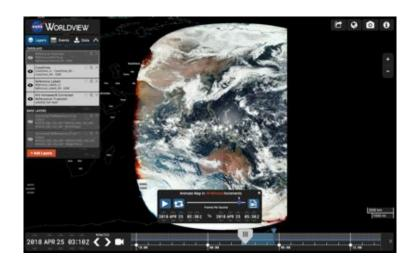
- Official support for delivery of vector data
  - Updates to ICD expected in early 2019 for review
- Existing WMS rasterization unchanged
- Additional WMTS access to "vector tiles"
  - Contain properties to style/filter and describe features
- "Vector Properties" metadata document in draft
  - Describe feature properties contained within vector tile
- Mapbox JSON Style documents define default/custom styling
  - Analogous to existing RGB colormap document
- Active prototyping expected in Q1 2019





#### Geostationary Imagery

- Currently supported/unleveraged functionality
- Similar ingest/access processes
  - Possible modifications due to reduced spatial coverage
- Support requires storage impact analysis
- Actively prototyping with GEONEX and SPoRT





... and now Worldview ...

